# LEGIBILITY NOTICE

A major purpose of the Technical Information Center is to provide the broadest dissemination possible of information contained in DOE's Research and Development Reports to busines industry, the academic community, and federal, state and local governments.

Although a small portion of this report is not reproducible, it is being made available to expedite the availability of information on the research discussed herein.



LA-UR -83-493

Conf - 530523 -- 1



Los Atemos National Laboratory is operated by the University of California for the United States Department of Energy under contract W-7405-ENG-36.

LA-UR--83-493

DE83 007563

TITLE: A Review of a Field Study of Radionuclide Migration From an Underground Nuclear Explosion at the Nevada Test Site



International Conference on Radioactive Waste Management SUBMITTED TO: International Atomic Energy Agency Seattle, WA, May 16-20, 1983

# DISCLAIMER

\_ BOTICE

as been reproduced from the best available opy to permit the broadest possible availbility.

This report was prepared as an account of work spansored by an agency of the United States Government. Neither the United States Government nor any agency thereo), nor any of their employees, makes any warranty, express or implied, or assumes any legal liability or responsi-ORTIONS OF THIS REPORT ARE JLLEGIBLE. It billty for the accuracy, completeness, or usefulness of any information, apparatus, product, or process disclosed, or represents that its use would not infringe privately owned rights. Reference herein to any specific commercial product, process, or service by trade name, trademark. manufacturer, or otherwise does not necessarily constitute or imply its endorsement, recommendation, or favoring by the United States Government or any agency thereof. The views and opinions of authors expressed herein do not necessarily state or reflect those of the United States Government or any agency thereof.

11

By acceptance of this article, the publisher recognizes that the U.S. Government retains a nonexclusive, royalty-free license to publish or reproduce the published form of this contribution, or to allow others to do so, for U.S. Government purposes

The Los Alamos National Laboratory requests that the publisher identity this article as work performed under the suscices of the U.S. Depertment of Energy





•

-- -

- · ·

# INTERNATIONAL ATOMIC ENERGY AGENCY

# INTERNATIONAL CONFERENCE ON RADIOACTIVE WASTE MANAGEMENT

Seattle, WA, USA, 16-20 May 1983

IAEA CN-43/ 469

A REVIEW OF A FIELD STUDY OF RADIONUCLIDE MIGRATION FROM AN UNDERGROUND NUCLEAR EXPLOSION AT THE NEVADA TEST SITE\*

> D. C. HOFFMAN, W. R. DANIELS, K. WOLFSBERG, J. L. THOMPSON, R. S. RUNDBERG, S. L. FRASER, K. S. DANIELS

> > Los Alamos National Laboratory Los Alamos, New Mexico United States of America

# A REVIEW OF A FIELD STUDY OF RADIONUCLIDE MICRATION FROM AN UNDERGROUND NUCLEAR EXPLOSION AT THE NEVADA TEST SITE\*

D. C. HOFFMAN, W. R. DANIELS, K. WOLFSBERG, J. L. THOMPSON, R. S. RUNDBERG, S. L. FRASER. K. S. DANIELS Los Alamos National Laboratory Los Alamos, New Mexico United States of America

### Abstract

A REVIEW OF A FIELD STUDY OF RADIONULCIDE MIGRATION FROM AN UNDERGROUND NUCLEAR EXPLOSION AT THE NEVADA TEST SITE. Results from a long term (9 year) field study of the distribution of radionuclides around an underground nuclear explosion cavity at the Nevada Teat Site are reviewed. The goals of this Radionuclide Migration project are to examine the rates of migration underground in various media and to determine the potential for movament, both on and off the Nevada Test Site, of radioactivity from such explosions, with particular interest in possible contamination of water supplies. Initial studies were undertaken near the site of the low-yield test Cambric, which was detonated 73 m beneath the water table in tuffaceous alluvium. Solid samples were obtained from just below ground surface to 50 m below the detonstion point, and water was sampled from five different regions in the vicinity of the explosion. Ten years after the test, most of the radioactivity was found to be retained in the fused debris in the cavity region and no activity above background was found 50 m below. Only tritium and \*\*Sr were present in water in the cavity At levels greater than re-ommended concentration guides for water in uncontrolled areas.

A satellite well is being used to remove water 91  $\oplus$  from the detonation point. During seven years (7 x 10° m<sup>2</sup>) of pumping, tritium, "\*Kr, "\*Cl, and "\*\*I have been detected in the water. Approximately 40% of the total tritium from the cavity region has been removed by pumping at the satellite well, and the maximum in the tritium concentration is clearly defined. Use of sensitive analytical techniques has permitted measurement of the very low concentrations of "\*Cl and "\*\*I present in the water. The "\*Cl peak precedes the tritiated warer, possibly as a result of anion exclusion. Additional analyses are in prograss to better define the shape of the "\*\*I concentration curve.

# INTRODUCTION

•\_

A field study of the distribution of radionuclides around an underground nuclear explosion cavity was initiated in 1974, about 9 years after detonation.<sup>1,2</sup> The goals of this initial experiment in the Radionuclide Migration (RNM) project were to determine the rates of migration underground in various media at the Nevada Test Site (NTS) and the potential for movement, both on and off the NTS, of radioactivity from underground nuclear explosions. There was particular interest in possible contamination of water supplies. It was also envisioned that the study might provide data applicable to the underground

Work performed under the auspices of the United States Department of Energy.

disp al of radioactive waste. The RNM project is sponsored by the Nevada Operations Office of the Department of Energy with the participation of the Los Alamos National Laboratory, the Lawrence Livermore National Laboratory, the United States Geological Survey, the Desert Research Institute, and support organizations.

The site of the 0.75-kt nuclear test Cambric, which was fired beneath the water table (294 m below the ground surface) in tuffaceous alluvium, was chosen for initial studies. It is anticipated that eventually tests in other geological media will be examined.

Cambric was chosen for a number of reasons, including the following: The Cambric explosion cavity is within an NTS water-supply aquifer. It was predicted that sufficient time had elapsed so that the cavity and chimney had filled with groundwater to the preshot static water level, 73 m above the detonation point. If so, any radionuclides present in the water would constitute a potential source for transport. Sufficient tritium ( $^{3}$ H or T) was present to provide an easily measurable tracer for water from the cavity region. The postshot debris also contained other radionuclides whose concentrations in the rubble and groundwater from the cavity and chimney regions could be measured and compared. (A summary of the radionuclide source term at the time of reentry is given in Table I.) The alluvium was believed to constitute a good medium for hydrologic studies because it is quite permeable and does not have large fissures or cracks through which the water might selectively flow. Finally, the

# TABLE I

# CAMBRIC SOURCE TERM TEN YEARS AFTER DETONATION

Nuclide	Half Life (years)	Activicy (C1)
эH	12.3	3.4 x 10 <sup>4</sup>
• •Kr	10.7	4.4
••Sr	29	34
1 • • Ru	1.0	2.8
1 2 Sb	2.8	3.2
1 <b>2 9</b> I	1.59 x 107	6.6 x 10 <sup>-1</sup>
117CB	3()	99
14 *Ce	0.78	0.4
157Pm	2.6	33
***Eu	5.0	6.4

small yield was expected to have had little effect on the local hydrology.

The field study began with completion of a satellite well (RNM-2S) 91 m from the Cambric cavity, followed by drilling of a re-entry well (RNM-1) through the cavity itself (Fig. 1), thereby procluding the possibility of contaminating the satell'te well with radioactivity from RNM-1.

Sidewall core samples were taken from RNM-1 from just below the ground surface to 50 m below the detonation point to measure the vertical distribution of radionuclides. The hole was cased and the casing perforated to permit pumping of water from different regions. In this way, variations in the radionuclide content of water from different intervals were determined, and the extent of natural radionuclide migration during the 9 years after detonation was examined.

Pumping of water from RNM-2S then induced sufficient articial gradient to draw water from the Cambric cavity to permit study of radionuclude migration. The appearance of tritiated water (HTO) in water from this satellite well signaled the forced breakthrough of water from the Cambric cavity region. Measurement of various radionuclides present in water pumped from RNM-2S provides a means of studying radionuclide transport under field conditions.

# ELEMENT DISTRIBUTION IN THE REGION OF THE CAMBRIC NUCLEAR EXPLOSION AFTER TEN YEARS

Three types of samples were removed from the RNM-1 reentry hole into the Cambric cavity: sidewall cores, pumped water, and water with contained gases. As drilling progressed, a total of 67 sidewall core samples was taken from RNM-1 at intervals ranging from 34 m below the surface to 37 m below the original detonation point. One core from each depth was placed immediately in a nitrogen-flushed, gas-tight, stainless-steel container for subsequent analyses of \*\* Kr, HT, HTO, and for gamma-spectral analysis. Other core samples were sealed in water-tight plastic bags for later gamma-spectral and radiochemical analyses to determine the concentrations of the various radionuclides present. The cores were also examined to determine the lithology of the medium at different depths. Solid samples and water removed from the sidewall cores from the lower cavity region were analyzed radiochem-ically for <sup>9</sup> Sr, <sup>197</sup>Cs, and <sup>228</sup> Pu, and effective distribution coefficients (ratio of the concentration in or on the solid to the concentration in the aqueous phase) were determined. These effective distribution coefficients are a measure of both retention in the fused material and sorption. The radionuclides were found to be almost entirely incorporated in or on the solid material (Table II).

# TABLE II

# EFFECTIVE DISTRIBUTION COEFFICIENTS

# IN THE LOWER CAVITY REGION

Nuclide	Approximate Effective Distribution Coefficient (ml/g)
•°Sr	10*
137Cs	10*
2 3 9 Fu	>10*

After sidewall core sampling had been completed and the hole had been cleaned, casing with appropriately placed, inflatable, external packers was installed. 1, 2 The packers minimized external water movement in the annular space between the casing and the wall. Beginning st the bottom, the water in five zones (ranging from below to above the cavity) was sampled successively by isolating the zones with internal packers and perforating the casing. Gas-tight water samples were taken at depth, and additional water samples were removed to the surface by a submersible pump. Representative activity levels of the radionuclides detected in water from each zone are given in Table III. Ten years after the test most of the radioactivity and the highest concentrations of all radionuclides were still found in the region of the original explosion cavity. No activity above background was found 50 m below the cavity. Measurements of HT and HTO removed from the cores and gas-tight water samples showed that more than 99.9% of the tritium was present as HTO. Although some \*\*Kr and tritium were found in the collapsed zone above the explosion region, they were concentrated in the cavity region. The measured \*\*Kr to T ratios for water from the explosion cavity zone were consistent with the relative amounts resulting from the Cambric test; the \*\*Kr seemed to be dissolved in the water. No krypton was observed in water or solid material from cores taken above the water table. Water from the region of highest radioactivity at the bottom of the cavity contained only tritium and \*\*Sr at levels higher than the concentration guides<sup>1, \*</sup> (CG) for water in uncontrolled areas.

By comparing the measured ratio of each nuclide detected in the water to the tritium in the water with the calculated ratio for the Cambric source term, an effective overall retention factor,  $E_d$ , for each nuclide (ratio of the total activity in or on the solid to the total activity in the equeous phase) was estimated. (This calculation assumes that all the radionuclides are retained below the water table and that the fraction of a nulcide not in the water was in the solid.)

TABLE III						
REPRESENTATIVE ACTIVITY LEV	ELS IN CAMBRIC					
WATER SAMPLES TEN YEARS AFT	ER DETONATION					

		Tritium Activity Level				vity Lev ∣pm/mst_)		
	Zone	(uC1/mt)	<sup>1</sup> Kr	•• Sr	· · · Ru	11150	1,, Ce	***Pu
	I (below cavity)	bg <sup>a</sup>	bg	bg	bg	bg	bg	bg
	II (lower cavity)	6.1	800	8	11	5	1.6	₹0.003
	III (upper cavity)	3.8	1200	5	4	2	1.4	₹0.003
•	IV (chimney)	0.084	70	5	nd <sup>b</sup>	nd	0.8	nd
	V (adjacent to chimmey)	0.028	20	0.2	nđ	nd	0.2	nd
	ccc	2 x 10 <sup>™</sup>		0.018	22.2	222	44.4	11.)

<sup>8</sup>bg = no activity detectable above background levels. nd = not detected. <sup>C</sup>CG = recommended<sup>3</sup>, concentration guide applicable to water in uncontrolled areas. Values for tritium and <sup>39</sup>Sr are public drinking water standards established in Ref. 4.

$$E_{d} = \frac{(A_{X}/A_{T})_{Cambric} - (A_{X}/A_{T})_{water}}{(A_{X}/A_{T})_{water}} = \frac{(A_{X} Cambric}{(A_{X} water})(A_{T} water}{(A_{X} water})(A_{T} Cambric}) - 1$$

Substituting 
$$\frac{A_{T}}{A_{T}} \frac{\text{water}}{\text{Cambric}} \ge 0.999 \stackrel{\sim}{\sim} 1 \text{ (Ref. 2)}$$

.

$$E_{d} = \frac{A_{X} Cambric}{A_{X} water} - 1$$

•

Then

$$E_d = \frac{A_X \text{ solid}}{A_X \text{ water}} \gtrsim K_d \frac{E_g \text{ solid}}{E_c \text{ water}}$$

or 
$$K_d = E_d \frac{wt.\% water}{100 - wt.\% water}$$

where  $K_d$  is the distribution coefficient.

The nuclides \*\*Sr, \*\*\*Ru, \*\*\*Sb, \*\*\*Cs, \*\*\*Pm, and \*\*\*Pu were all found to have high retention factors, indicating they are either retained in the fused debris or highly sorbed on the solid material, or both (Table IV).

Additional information describing early work at RNM-1 is given in Refs. 1 and 2.

# TRANSPORT OF RADIONUCLIDES TO THE SATELLITE WELL

The satellite well RNM-2S is located 91 m from the Cambric explosion cavity. Pumping was begun in October 1975 at a rate of about 1 m<sup>3</sup>/min; in October 1977 the rate was increased to about 2.3 m<sup>3</sup>/min. Significant amounts cf tritiated water, signaling arrival of water from the Cambric cavity region, were detected after a total of 1.44 x  $10^6$  m<sup>3</sup> of water had been pumped from RNM-2S.

The tritium concentration in water from RNM-2S reached a maximum just below the maximum permissible<sup>3</sup> concentration (3nCi/ml) for drinking water in controlled areas and is now decreasing (Fig. 2). Pumping of 7.09 x 10<sup>6</sup> m<sup>3</sup> of water from RNM-2S (by early October 1982) removed 42% of the tritium available from Cambric. Figure 3 shows a comparison of the transport of tritiated water to the satellite well with the calculations of Sauty<sup>5</sup> for instantaneous tracer injection in a radial, converging flow field, similar to the RNM experiment. The dimensionless time is given on the upper abscissa. A dimensionless, time T\_, of one corresponds to the time required to pump the volume of water contained in a cylinder whose radius is the distance from the satellite well to the source. The dimensionless concentration,  $C_{\mu}$ , is the concentration relative to the maximum concentration defined by the data. This treatment invokes symmetry and treats the source as an annular ring.

The shape of the elution curve depends on the Peclet number, which is inversely proportional to the dispersivity. An excellent fit to the data was obtained with a Peclet number of 10, corresponding to a dispersivity of 9.1 m. This result can be compared with the data presented by Borg et al., <sup>6</sup> who reported longitudinal dispersivity values that were estimated by calibrating mathematical models for transport against observed transport in various field studies. Values ranged from 11.6 to 91 m for a wide variety of lithologies; the value was 21.3 m for a sand or gravel deposit -- the lithology that probably most closely resembles the tuffaceous alluvium of the current experiment.

Chlorine-36 produced by the Cambric event has been detected in water samples from RNM-2S using accelerator-based mass spectrometry. The technique is described in Ref. 7. A comparison of the concentrations of tritiated water and <sup>3\*Cl</sup> is given in Fig. 4. As for tritium, the two-dimensional solutions of Sauty<sup>3</sup> were used to fit the <sup>3\*Cl</sup> data and an excellent fit was obtained with Peclet number 10 (Fig. 5).

TABLE IV						
RETENTION	FACTORS	FROM	CAMBRIC	WATER	SAMPLE S	

Zone	<u> </u>	(**Ru	!*•\$b	1, , , CB	IN Pm	AVPU_
I (below cavi )	bg <sup>a</sup>	bg	bg	Ъg	bg	bg
II (lower cavity)	2.1x10'	1.0x10 <sup>3</sup>	2.9x10 <sup>3</sup>	2.5x10*	<b>≥</b> 10•	≥3.2x10'
III (upper cavity)	1.6x10'	1.9x10 <sup>3</sup>	3.6x10 <sup>3</sup>	1.8x10*	nď	≥1.9 x 10'
IV (chimney)	3.9x10'	nd <sup>b</sup>	nđ	6.6x10'	nd	nd
V (adjacent to	3.1x10*	nd	nđ	1.1710*	nd	nd
<pre>✓ _ chimney)</pre>						

<sup>a</sup>bg = no activity detectable above background levels. <sup>b</sup>nd = not detected.

The breakthrough of  ${}^{36}$ Cl appears to occur earlier than that of tritium, and the maximum in the chloride concentration clearly occurs before that of tritium. The phenomenon whereby anions are eluted earlier than cations or neutral species from packed columns has been observed in soil coemistry studies<sup>6,9</sup> and column chromatography and is called anion exclusion. The effect has been shown to occur in soils containing smectites, and it correlates fairly well with the cation exchange capacity of the soil. Anion exclusion is due to the negative surface charge on aluminosilicates which repels anions, thereby effectively constricting the pores and making the intragranular porosity of the mineral unavailable to negatively charged species.

A method has been devised for determining the concentration of <sup>129</sup>I in RNM waters by neutron activation and counting of the <sup>130</sup>I product.<sup>10</sup> Although the concentrations are well below the concentration guide<sup>3</sup> for water in an uncontrolled area (the concentration of <sup>129</sup>I in RNM-1 water was 1.1 x 10<sup>-6</sup>  $\mu$ Ci/mL; the CG is 6 x 1<sup>6</sup>  $\mu$ Ci/mL), the observation is s'\_jufficant because <sup>129</sup>I is considered a hazardous radionuclide in the storage of nuclear waste.<sup>11</sup> The high ranking of <sup>129</sup>I is due to its biological activity and lack of sorption on most minerals.

The concentration of 12°I was determined in samples taken from RNM-1 before pumping started on RNM-2S. The concentration of 12°I in water removed from the lower cavity region is ~2.6 x 101° atoms/liter. The highest concentration of 11°I measured in the RNM-2S samples was 7.6 x 101° atoms/liter. The iodine and tritium concentrations for RNM-2S water are plotted in Fig. 6. The breakthroughs in the two curves occur at approximately the same volume; however, it is not clear that the maxima coincide. If the iodine were present as an anionic species, the breakthrough and peak should precede the tritium as they do for <sup>10</sup>Cl. A stability diagram for iodine (Fig. 7) was calculated using the half-cell potentials of Kahn and Kleinberg<sup>12</sup> for  $10^{-7}$  M iodine. The complex behavior of iodine in dilute solutions was discussed by Kahn and Kleinberg. The dashed line in Fig. 7 represents the Eh of fully oxygenated water. The pH of the groundwater around Cambric is about 7.5 to 8. Bearing in mind that the concentration of iodine in natural water is approximately  $10^{-7}$  M, if the groundwater were air-saturated, the dominant species should be HIO, a neutral species. This would be a possible explanation for a smaller anion exclusion effect.

Relative to the concentrations measured in RNM-1, only about one quarter as much <sup>129</sup>I as tritium has been recovered at RNM-2S. Whether this is due to retardation, peak broadening resulting from multiple species, loss of iodine to organic material, or some other mechanism of removal remains to be seen. The loss of iodine tracer in elutions through soil columns has been observed in laboratory experiments.<sup>12</sup> Recoveries of <sup>131</sup>I from 44 to 15% were obtained in these experiments for three soils, and increasing quantities of clay, silt, and organic matter appeared to reduce the recovery of iodine. This loss of iodine may be related to the presence of HIO which is believed<sup>12</sup> to disproportionate to form a reactive unidentified species which may react with organic material or perhaps even silica.

Since the observation of tritium in water from the satellite well, samples with contained gases have been taken by pumping from RNM-2S and from RNM-1. Analyses of these samples show the presence of \*5Kr (Fig. 8), which was transported from RNM-1 to RNM-2S in the water. The \*\*Kr/T atom ratios are relatively constant at a value of approximately 0.4x 10<sup>-\*</sup>, considerably lower than that of 1.22 x  $10^{-4}$  calculated for Cambric. So far the reason for this is not known; however, it may be related to events occurring at RNM-1. The pump and packers in RNM-1 were left in a configuration such that pumping removes water from Zones IV (chimney region) and V (just outside the chimney); most of the water production is believed to be from Zone IV. Data for water pumped from RNM-1 are presented in Table V. The concentrations of tritium and \*\*Kr in water from RNM-1 have decreased by more than a factor of 1000, presumably as a result of pumping at RNM-2S; however, the \*\*Kr concentration is apparently decreasing more slowly than the tritium concentration. The \*\*Kr/T ratios obtained for samples collected from RNM-1 after pumping began at RNM-2S are consistently greater than the calculated ratio for Cambric. Other data show that the concentrations of "Sr and 137Cs in water pumped from RNM-1 have also decreased significantly (factors of 100 and 15, respectively) as a result of pumping at RNM-2S.

Twenty four 55-gallon (0.21-m<sup>3</sup>) water samples, taken at intervals from RNM-2S since the first observation of tritium,

have been reduced to solid residues by evaporation, and the gamma-ray spectra have been measured. With the possible exception of a very small amount of <sup>106</sup> Ru (<1% of that produced in Cambric),<sup>16</sup> no gamma-emitting nuclides have been identified in these samples. Radiochemical analyses of water samples for <sup>137</sup> Cs and <sup>90</sup> Sr have also given negative results.

# SUMMARY AND CONCLUSIONS

The available source term for radionuclides in the region of the Cambric nuclear explosion was determined. Drillback cores were obtained and analyzed, and water was pumped from several vertical zones and analyzed. Most of the radioactivity produced in the detonation was found to be retained in the fused debris with only low concentrations in the water which had been in contact with the debris for nearly ten years. Most of the radioactivity and the highest specific activities of all radionuclides were found to be in the region of the original explosion cavity. No activity was found 50 m below the cavity. Water from the region of highest radioactivity at the bottom of the cavity contained only tritium and <sup>90</sup> Sr at levels higher than the recommended concentration guides for water in uncontrolled areas.

During seven years  $(7 \times 10^6 \text{ m}^3 \text{ of water})$  of pumping from a satellite well located 91 m from the Cambric cavity, tritium, which is present as HTO and chemically the same as the water, \*5Kr, which seems to be dissolved in the water, <sup>36</sup>Cl and <sup>129</sup>I, presumably as anionic or p ssibly neutral species, have been observed in water removed from this well. There is some evidence for the possible transport of minute amounts of 1.0-year <sup>106</sup>Ru (< 1% of that produced in the explosion). The results from RNM-?S indicate that, in general, radionuclide sorption is \_fficiently high to preclude the transport of most nuclides, particularly cationic species, from the original cavity to the satellite well in the near future. Pumping and radioassay of water from the satellite well will be continued in order to investigate the possible arrival cf other poorly sorbing species.

# ACKNOWLEDGMENTS

We are indebted to the many individuals from Los Alamos and Livermore National Laboratories, the US Geological Survey, the Desert Research Institute, and other organizations who participated in this study and whose results are included in this report. The encouragement and support of the Nevada Operations Office of the US Department of Energy are also gratefuliy acknowledged.

TABLE V COMPARISON OF 85 Kr AND TRITIUM CONCENTRATIONS IN RNM-1 WATER

		Volume	Concent	• * Kr/T Atom Ratio		
Entry	Date	Mater <u>(10° m²)</u>	(10° atoms/mt)	(10" ALORE/RL)	<u>(x 10°</u> )	<u>_R<sup>C</sup></u>
Original - Zone IV	08/08/75	0	3100	570	1.6	1.5
Original - Zone V	08/14/75	0	790	110	1.4	1.2
Zones IV + V	10/04/77	1.17	66	610	92	75
Zones IV + V	11/30/77	1.34	41	49	12	10
Zones IV + V	09/04/79	3.50	5.4	4.6	0.5	7
- Zones IV + V	10/05/81	5.89	2.7	1.5	5.6	5
Zones IV + V	04/01/82	5.48	1.7	0.55	3.3	3

Total volume of water removed from RNH-25 by indicated date.

# <sup>D</sup>Values corrected to Cambric zero time. <sup>C</sup>liessured \*\*Kr/T divided by \*\*Kr/T calculated for Cambric (1.22 x $10^{-1}$ ).

### REFERENCES

- [1] HOFIMAN, D. C., STONE, R., and DUDLEY, W. W., JR., Radioactivity in the Underground Environment of the Cambri-Nuclear Explosion at the Nevada Test Site, Los Alamos Scientific Laboratory report LA-6877-MS (1977).
- [2] HOFFMAN, D. C., A Field Study of Radionuclide Migration, in Radioactive Waste in Geologic Storage, S. Fried, Ed., ACS Symposium Series, No. 100, 1979, p. 149.
- [3] Standards for Radiation Protection, ERDA Manual, Ch. 0524 (1977).
- [4] National Interim Primary Drinking Water Regulations, 40CFR 141 (1978).
- [5] SAUTY, J.-P., An Analysis of Hydrodispersive Transfer in Aquifers, Water Resources Research 16, 145 (1980).
- [6] BORG, I.Y., STONE, R., LEVY, H. B., and RAMSPOTT, L. D.. Information Pertinent to the Migration of Radionuclides in Ground Water at the Nevada Test Site, Part 1: Review and Analysis of Existing Information, Lawrence Livermore Laboratory report UCRL-52078 (1976).
- [7] LITHERLAND, A.E., Ultrasensitive Mass Spectrometry with Accelerators, Ann. Rev. Nucl. Part. Sci. 30, 437 (1980).
- [8] THOMAS, G. W. and SWOBODA, A. R., Anion Exclusion Effects on Chloride Movement in Soils, Soil Sci. 110, 163 (1970).

- [9] KAUFMAN, W. J., and ORLOB, G. T., An Evaluation of Groundwater Tracers, Trans. Am. Geophys. Union <u>37</u>, 297 (1956).
- [10] DANIELS, W.R., Ed., Laboratory and Field Studies Related to the Radionuclide Migration Project, Annual Report, October 1, 1981 - September 30, 1982, Los Alamos National Laboratory report LA-9691-PR (1983).
- [11] BARNEY, G. S. and WOOD, B. J., Identification of Key Radionuclides in a Nuclear Waste Repository in Basalt,
  Rockwell Hanford Operations report RHO-BWI-ST-9 (May 1980).
- [12] KAHN, M. and KLEINBERG, J., Radiochemistry of Iodine, NAS-NRC Nuclear Science Series, NAS-NS-3062 (1977).
- [13] KAUFMAN, W. J. and ORLOB, G. T., An Evaluation of Ground-Water Tracers, Trans. Amer. Geophys. Unio: <u>37</u>, 297 (1956).
- [14] COLES, D. G. and RAMSPOTT, L. D., Migration of Ruthe ium-106 in a Nevada Test Site Aquifer: Discrepancy Between Field and Laboratory Results, Science <u>215</u>, 1235 (1982).

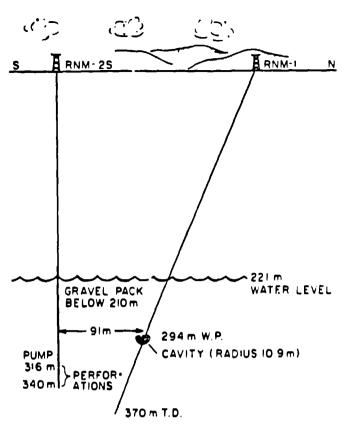


FIG. 1. Schematic of the Cambric site.

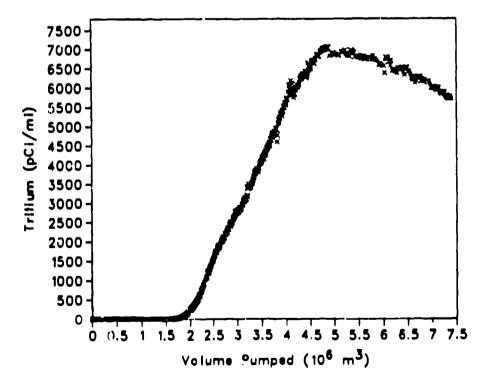


FIG. 2. Tritium concentration in water from RNM-2S, corrected to Cambric zero time. Irregularities correspond to periods during which the pump was not operating.

-12-

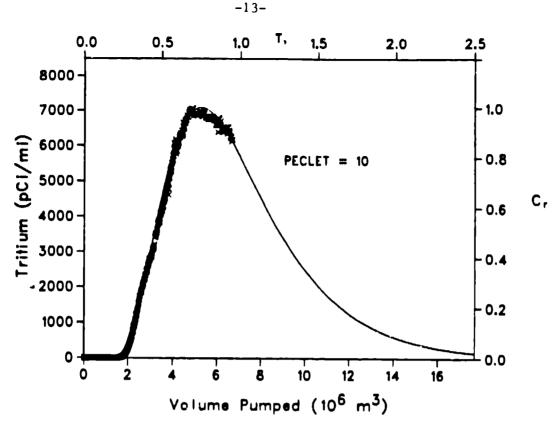


FIG. 3. Tritium concentration data for RNM-2S water and calculated elution of tracer after instantaneous tracer injection in a radially converging flow field for Peclet number 10.

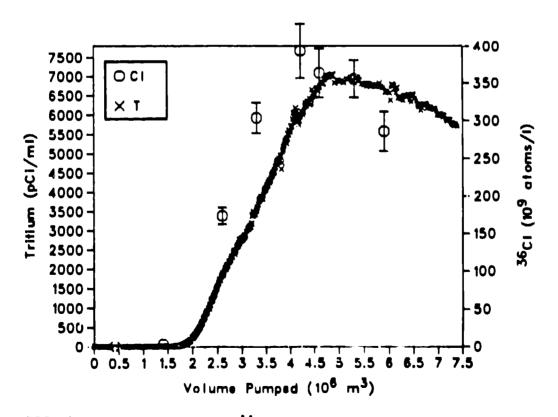


FIG. 4. Concentrations of <sup>\*\*</sup>Cl and tritium in RNM-2S. The error bars are the standard deviations for single measurements; they were obtained from the errors associated with the measurements and estimated uncertainties for various parameters entering into the calculation.

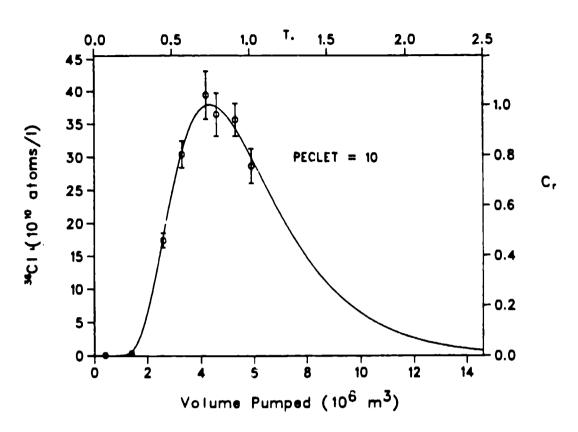


FIG. 5. Chlorine-36 concentration data for RNM-25 water and calculated elution of tracer after instantaneous tracer injection in a radially converging flow field for Peclet number 10.

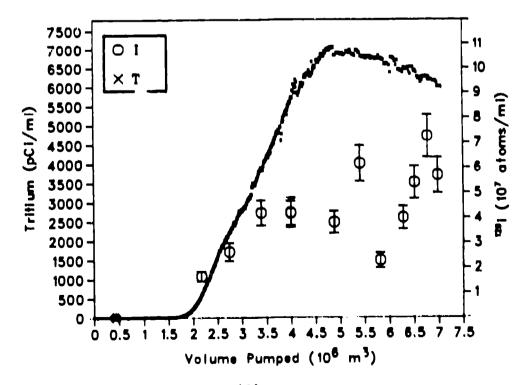


FIG. 6. Concentrations of "1" I and tritium in KNM-25 water.

-14-

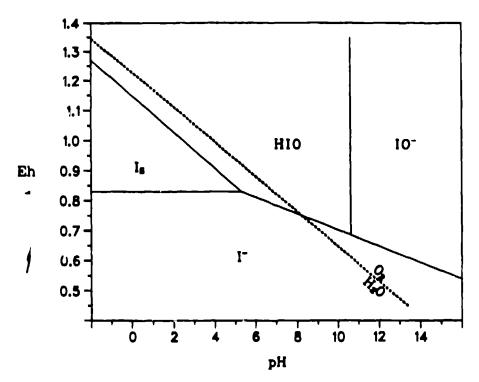


FIG. 7. Indine stability diagram (total indine concentration  $10^{-7}$  M).

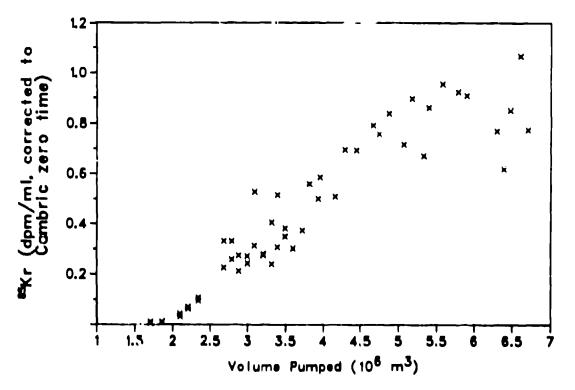


FIG. 8. Krypton-85 concentration in water from RNM-2S, corrected to Cambric zero time.